


HIGHLY VISIBLE OFFICE BUILDING AVAILABLE FOR SALE OR LEASE



500 E. TOWNSHIP LINE ROAD | HAVERTOWN, PA














500 E. TOWNSHIP LINE ROAD, HAVERTOWN, PA 19083

PROPERTY SUMMARY



PROPERTY DESCRIPTION

- 2,400 SF RETAIL END CAP AVAILABLE FOR LEASE
- Two-story building
- Ideal for professional, retail or medical users
- Excellent visibility with signage and access
- Drive-thru available
- · Located in a densely populated area
- Close proximity to retail, financial institutions, restaurants, and Septa transit
- Easy access to Route 1, Route 476, Route 30, and Route 76
- 10 miles from the Philadelphia Airport



OFFERING SUMMARY

-11 6
all for more information
12,000 SF
•

DEMOGRAPHICS	1 MILE	3 MILES	5 MILES
Total Households	9,077	91,791	226,621
Total Population	24,155	242,438	607,183
Average HH Income	\$80,672	\$78,595	\$72,878

CONTACT: Todd Monahan

Executive VP & Managing Director 610.213.1648

todd.monahan@wolfcre.com

Bethany Brown Vice President 267.226.6602 bethany.brown@wolfcre.com

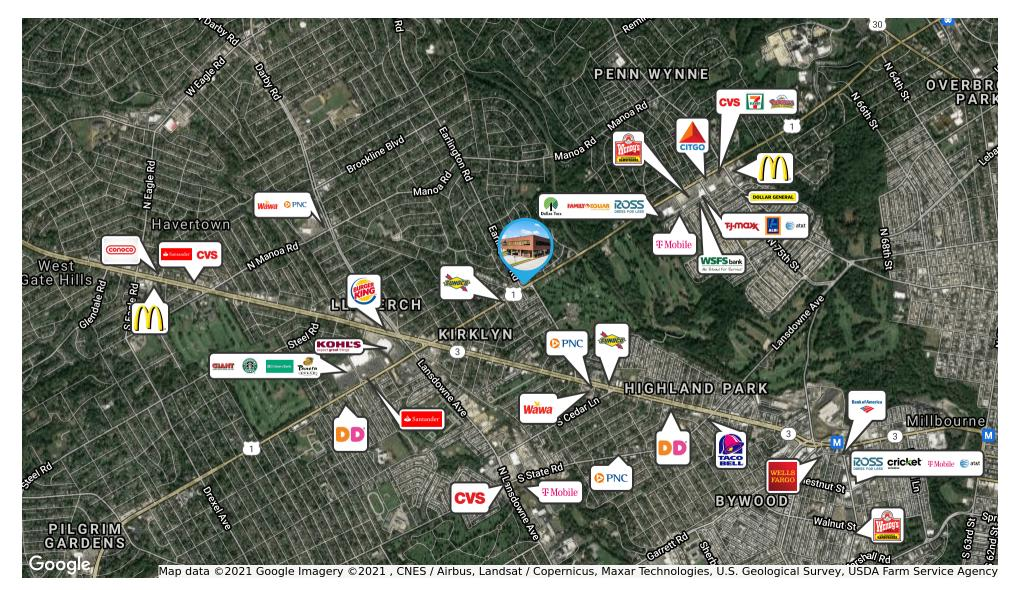
he foregoing information was furnished to us by sources which we deem to be reliable, but no warranty or representation is made as to the accuracy thereof. Subject to correction of errors, omissions, change of price, prior sale or withdrawal from market without notices.







RETAILER MAP



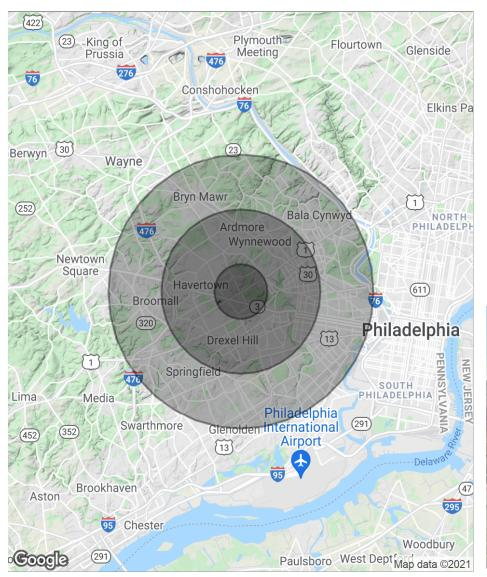
The foregoing information was furnished to us by sources which we deem to be reliable, but no warranty or representation is made as to the accuracy thereof. Subject to correction of errors, omissions, change of price, prior sale or withdrawal from market without notice.





500 E. TOWNSHIP LINE ROAD, HAVERTOWN, PA 19083

DEMOGRAPHICS MAP



POPULATION	1 MILE	3 MILES	5 MILES
Total population	24,155	242,438	607,183
Median age	37.5	36.7	36.3
Median age (male)	37.3	35.0	34.1
Median age (Female)	38.0	38.3	38.1
HOUSEHOLDS & INCOME	1 MILE	3 MILES	5 MILES
HOUSEHOLDS & INCOME Total households	1 MILE 9,077	3 MILES 91,791	5 MILES 226,621
Total households	9,077	91,791	226,621
Total households # of persons per HH	9,077	91,791	226,621

^{*} Demographic data derived from 2010 US Census



he foregoing information was furnished to us by sources which we deem to be reliable, but no warranty or representation is made as to the accuracy thereof. Subject to correction of errors, omissions, change of price, prior sale or withdrawal from market without notice

